Development Review Committee Agenda

Chehalis Building and Planning Department MAY 8, 2024, at 9 A.M.

Meeting Location: Chehalis Airport Conference Room

9:00 AM AC-24-015; 1600 N. National Ave Castleberry Commercial LED Signs

Applicant proposes to install two 10'x30' LED billboard signs back-to-back at 1600 N. National Ave. Lewis County Parcel 005609005000 is zoned CG-General Commercial.

9:30 AM AC-24-016; 1582 Bishop Road Jesus Name Pentecostal Church

Applicant proposes site improvements to include paving of existing gravel parking, reconfigure driveway access, and construction of a new 24,000 sf recreation and assembly hall at 1582 Bishop Road. Lewis County Parcel 017702001000 is zoned CG-General Commercial.

10:00 AM SE-24-007; Annual 5K Run/Walk Charity Event

Special Event Permit for Better Homes & Garden Real Estate/ NW Home Team hosting their annual 5K run/walk charity event.

10:30 AM SE-24-008; Law Enforcement Torch Run

Special Event Permit for Lewis County Law Enforcement, hosting their annual Torch Run.

10:45 AM SE-24-009; Community Farmers Market

Special Event Permit for Downtown annual Farmers Market located on Boistfort Street.

11:00 Interdepartmental staff meeting.

Join Zoom Meeting

https://us06web.zoom.us/j/83910241095?pwd=dUI1Ym0rTkt6SHZCZjkxUTRHVDBUUT09

Directions to Development Review Committee

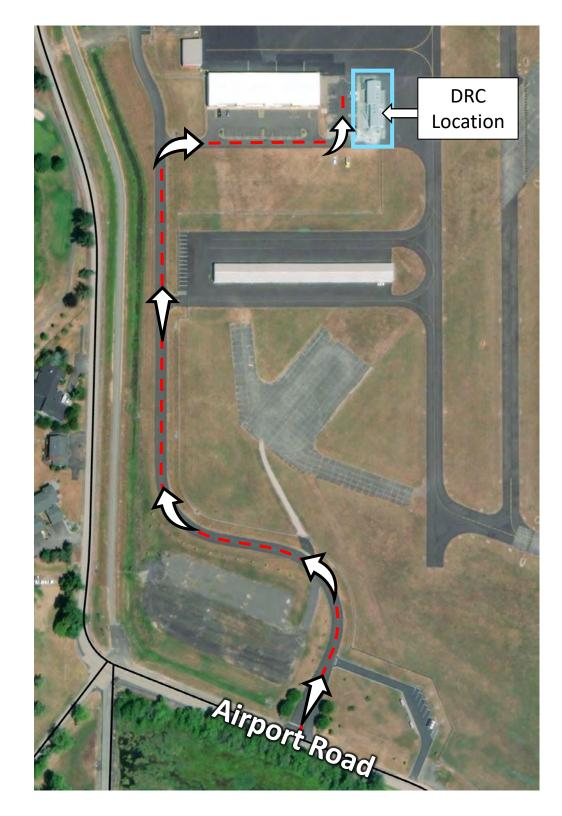
Chehalis Airport Conference Room



Coordinates:

(46.672787, -122.984924)

or 46° 40' 22.0332" N 122° 59' 5.7264" W





Return your conference application to Community Development Department

1321 S Market Blvd. Chehalis, WA 98532 (360) 345-2229

www.ci.chehalis.wa.us email: comdev@ci.chehalis.wa.us

JOB SITE ADDRESS: 1600 N National Ave	PARCEL #: 005609005000
APPLICANT / CONTACT PERSON:	CONTRACTOR ENGINEER SURVEYOR:
NAME: Kaitlynn Glasco-Fuller Designs	COMPANY NAME: Fuller Designs
ADDRESS: 1111 Kresky Ave, Suite 100	CONTACT NAME: Aaron Fuller, PE
CITY/ST/ZIP: Centralia, WA 98531	ADDRESS:1111 Kresky Ave, Suite 100, Centralia, WA 9853
PHONE#: (360) 807-4420	PHONE #:(360) 807-4420
EMAIL: Kglasco@fullerdesigns.org	EMAIL: Afuller@fullerdesigns.org CONTRACTORS L&I #:
Is the property owner the same as the contact persor	
DETAILED PROJECT DESCRIPTION: Install two 10)'x30' LED billboard signs back-to-back.
	nly the plan(s) submitted will be reviewed for compliance with applicable alis employees to enter and remain on the property for the purpose of review ated to this proposal. Date:
Carty Glasco	4/2/2024
Name (print):	Telephone #:
Kaitlynn Glasco	(360) 807-4420
Office use only	
Received by:	Date Received:
Parcel #:	
Permit #:	
Zoning:	
Flood Zone: Yes No	
Zone Classification:	



Community Development Department 1321 S. Market Blvd., Chehalis, WA 98532

360. 345.2229/Fax: 360.345.1039

www.ci.chehalis.wa.us email: comdev@ci.chehalis.wa.us

Pre-Application Conference Request

Dear Customer:

Thank you for your interest in the City of Chehalis. The City's pre-application conference process is designed to provide you with the requisite level of information necessary for you to submit a complete application package that will facilitate a thorough and expedient permit review for your project. Representatives from the City's planning, engineering and fire department will attend the pre-application meeting. The objective is to provide you with guidance related to the necessary information, studies and various permit review process that may be required for your specific project.

The following list contains important information regarding the pre-application meeting process:

- 1. Pre-application meetings are held on a weekly basis on Wednesday mornings. Scheduling of these meetings is subject to the availability of staff and meeting time slots.
- 2. Pre-application meetings are scheduled approximately two weeks in advance from the date the preapplication meeting packet is submitted. Submittals shall be electronic and pdf formatting.
- 3. Be advised that the City of Chehalis is a public entity and information exchanged in the pre-application meeting process is considered public information and subject to public disclosure requests.
- 4. Information conveyed by staff during the pre-application meeting is in response to the materials submitted by the applicant. Any changes to the plans, incomplete or incorrect submittal information may invalidate the information conveyed during the pre-application meeting.
- 5. A pre-application meeting is not intended to provide analysis relative to a proposed project, but to provide you with elements, issues, and information that are required and will allow you to submit a complete and thorough application package that will facilitate an expedient review.

Should you have any questions related to the pre-application process, please feel free to contact the City of Chehalis Building and Planning Department at 360.345.2228.

<u>Submittal Requirements</u>- For your application to be considered complete, submit the following information.

- 1. A complete and signed Pre-Application Conference Request Form.
- 2. Preliminary site plan showing the existing and proposed on site structures and improvements. At minimum it shall contain the following:
 - 1. drawn to scale; and
 - 2. any proposed new structures with dimensions; and
 - 3. any existing structures with dimensions; and
 - 4. setbacks from the parcel line to all new and existing structures as well as distances between structures; and
 - 5. any proposed or existing water and/or sewer lines with dimensions from the right of way, property lines and structures; and
 - 6. access driveway or easement road, existing and proposed with dimensions and distance from property lines; and
 - 7. any proposed or existing easements that affect the property with dimensions; and
 - 8. show roads and sidewalks and all onsite parking areas with dimensions; and
 - 9. north directional arrow.



1111 Kresky Ave, Suite 100 Centralia, WA 98531 (360)807-4420

4/2/2024

Re: City of Chehalis Community Development

1321 S Market Blvd. Chehalis, WA 98532

RE: Castleberry Commercial LED Sign

Project Address: 1600 N National Ave, Chehalis, WA 98532

Parcel #: 005609005000

City of Chehalis Staff,

Please accept this narrative and attached site plan for the DRC conference. The following narrative is intended to provide an overall direction of the development and help address most questions that may arise prior to the DRC meeting.

Existing Conditions

This project consists of a single parcel on the corner of N National Ave and Coal Creek Rd in the city limits of Chehalis. There are currently no structures on the property. The site is prepped for construction of a new 60'x40' commercial building which is anticipated to be built later this year under a separate project already approved by the city. The site is paved, fenced, and contains a stormwater detention pond.

Water, sewer, and electric services have been run to the site and are ready to be used in the new building once constructed. Electrical and communication conduit for signage is also already onsite and adjacent to the proposed sign location.

Proposed Improvements

This project proposes to install two 10'x30' LED billboard signs back-to-back near the edge of the property line along N National Ave. One sign will face northbound, while the other will face southbound. See attached site plan for proposed location. Located at the bottom of this narrative are pictures of similar signs located just north of the property as well as a specifications sheet.

Zoning

The project is zoned CG-General Commercial.

Wet Utilities

Water and sewer will not be affected by this proposal. Installation of posts will avoid all utilities.

Dry Utilities

Power is on site and connected to the Lewis County PUD. Telecommunications are provided by Comcast/Century Link.

Stormwater

A Stormwater detention pond with treatment and flow control facilities is located onsite. This proposal will not affect stormwater drainage.

Critical Areas

All critical areas were addressed and mitigated during the land use approval process. The proposed location of the signs would avoid any critical area buffers.

Roads/Access

The site currently has direct access from Coal Creek Rd. A fence with a gate has been installed for security. The sign will be adjacent to the already constructed onsite parking and not need further access.

Buildings

No new buildings are associated with this proposal.

Thank you for accepting this application for DRC Review. We look forward to receiving your comments and preparing the project for full submittal. Feel free to call or email if you have any questions.

Sincerely, Aaron Fuller, PE Fuller Designs (360) 807-4420 (Office) Afuller@fullerdesigns.org

Additional questions for consideration:

1. Can the signs encroach on the Right-of-Way similar to the signs located just north of this property? (see below) If so, what process would need to take place to get this approval?



BLD-0300 10' X 30' PRODUCT SPECIFICATIONS



Power Requirements:

29 amps

Brightness*:

7,500 nits when shipped

Service Access:

Front and rear access-standard

Environmental Protection:

Fully-sealed IP-67 module, fully-sealed power supply, and PLR

LEDs per Pixel:

3 color matched LEDs: 1 red, 1 green, 1 blue

Viewing Angle:

160° H x 70° V

Compliance Information:

UL, cUL, UL-Energy Verified, IBC 2015, 2018, FCC Compliant

Operating Temperature:

-30° to +120° F (-34° to +49° C)

Contrast:

Improved, non-reflective louver design

Color Capability:

19 bit - 144 quadrillion

Light Control Standards:

Complies with local, federal, and industry light output standards

Diagnostics:

Advanced diagnostics checks the following:

- Module and display temperatures
- Display dimming
- Non-visual alerts
- Visual inspection

Filterless Display:

Less maintenance, sealed components with increased reliability

Display Calibration:

Factory calibrated individual LEDs

Display Dimming:

256 dimming levels

Visual Verification:

Webcam

SmartLink":

Optional Remote control and redundant communication

Multidirectional Light Sensor System:

Multi-direction sensing with power-saving algorithms

Surge Suppression:

Standard

DIGITAL BILLBOARD MODEL SPECIFICATIONS

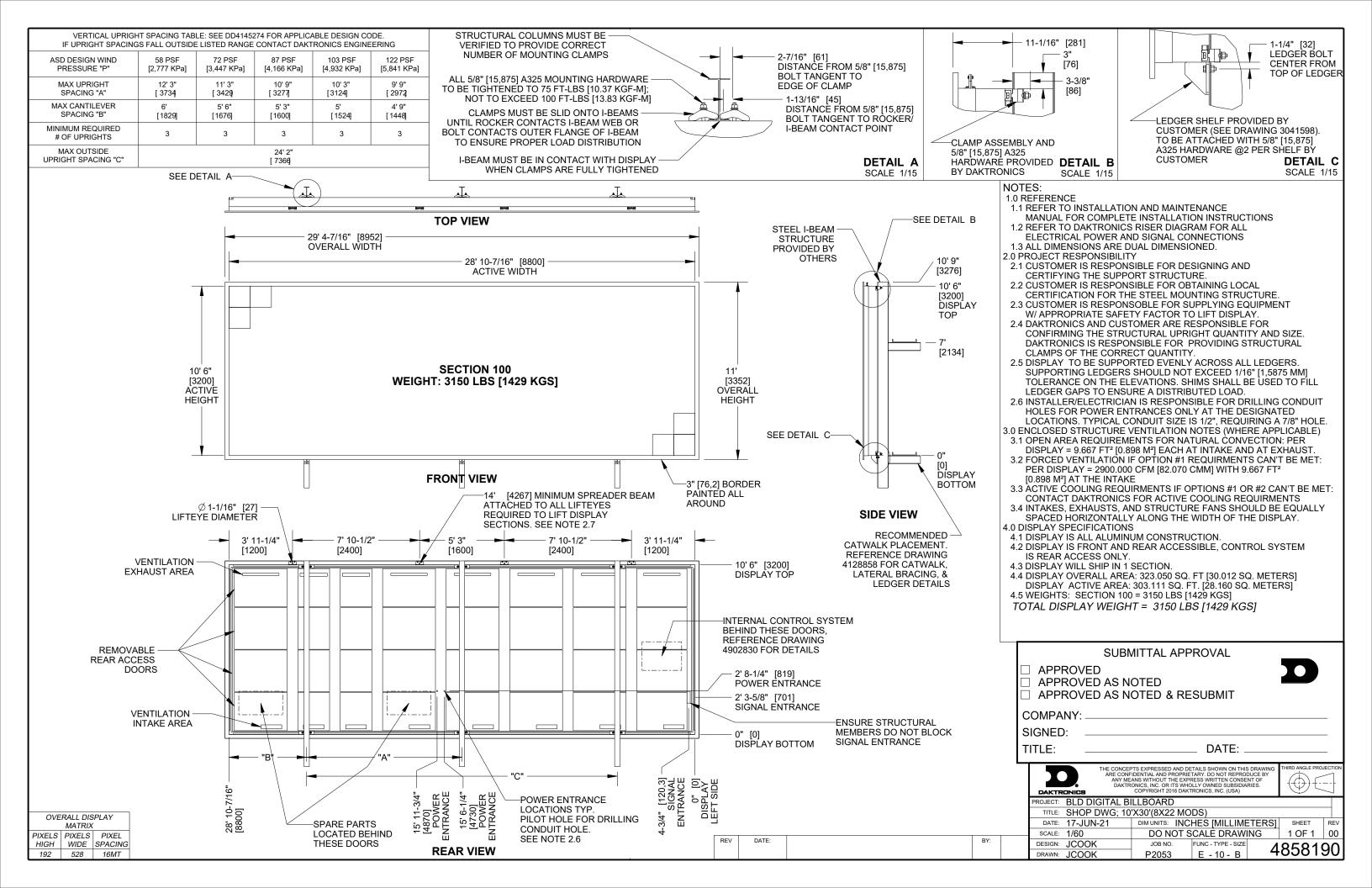
SIZE (INDUSTRY NAMES)	DISPLAY SIZE ACTIVE AREA	OVERALL DISPLAY SIZE	ROWS AND	PIXEL SPACING (mm)	DISPLAY	OPERATING AMPS**	POWER REQUIREMENTS
10' x 30'	10'6" x 28'11	11'0" x 29'5"	192 x 528	16 MT	3,100 lbs (1,409 kg)	6 amps	29 amps

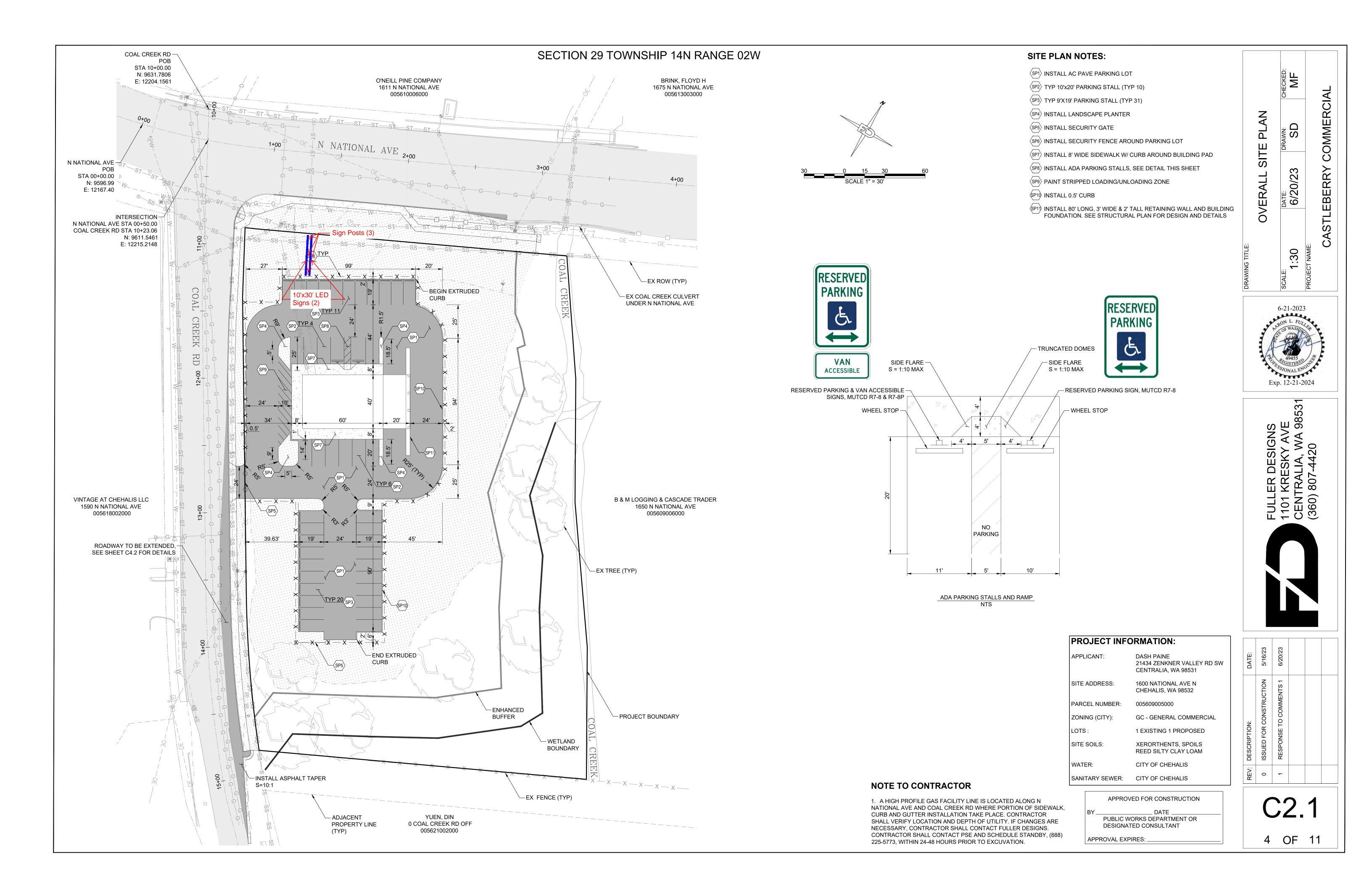
*Brightness can be adjusted to meet local regulations.

For precise measurements, request a Daktronics shop and riser drawing.



^{**}Measurements based on content over a 24 hour period







Return your conference application to Community Development Department

1321 S Market Blvd. Chehalis, WA 98532 (360) 345-2229

www.ci.chehalis.wa.us email: comdev@ci.chehalis.wa.us

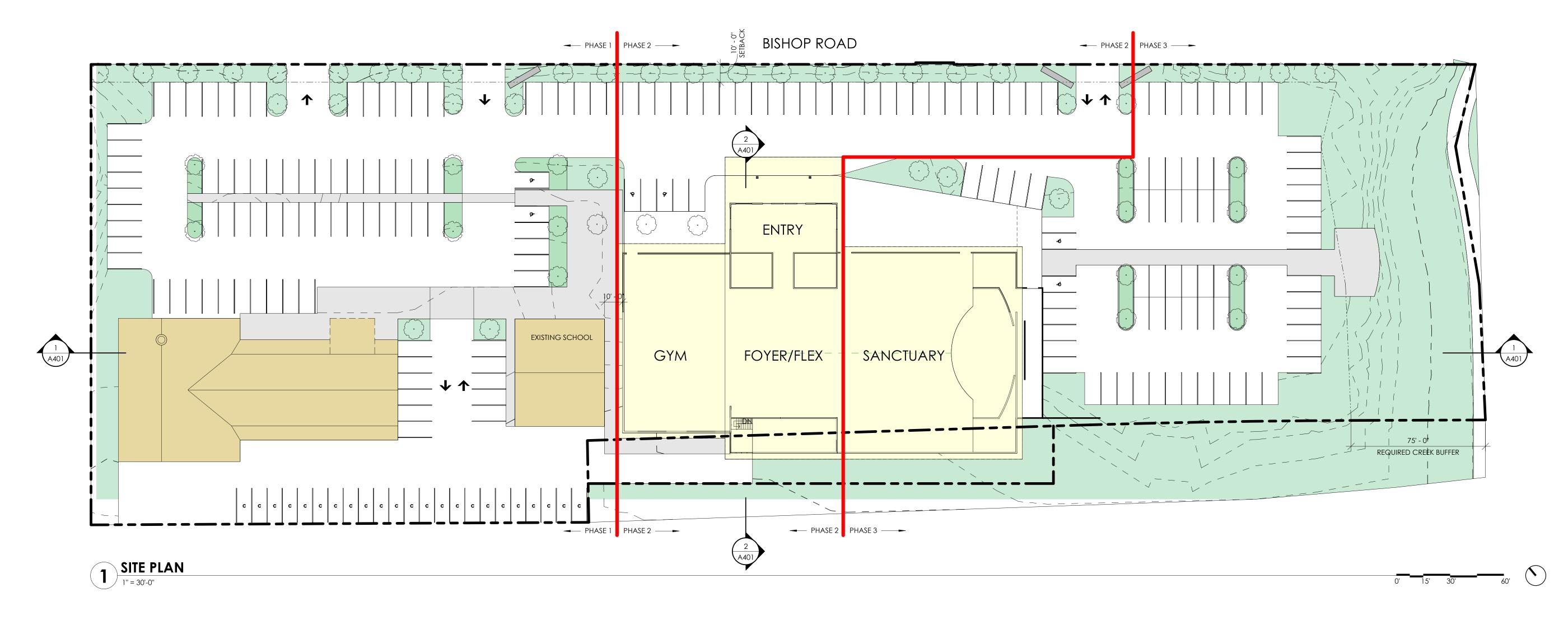
JOB SITE ADDRESS: 1582 BISHOP ROAD	PARCEL #: 017702001000			
APPLICANT / CONTACT PERSON: NAME:JOSH GOBEL ADDRESS: 510 CAPITOL WAY SOUTH CITY/ST/ZIP: OLYMPIA, WA 98501 PHONE#: 360-226-1945 EMAIL: _JOSH@CARVEARCH.COM	CONTRACTOR / ENGINEER / SURVEYOR: COMPANY NAME: CONTACT NAME: ADDRESS: PHONE #:			
DETAILED PROJECT DESCRIPTION:				
SITE IMPROVEMENTS TO INCLUDE PAVING	•			
RECONFIGURE DRIVEWAY ACCESS, AND TRECREATION AND ASSEMBLY HALL.	HE CONSTRUCTION OF A NEW 24,000 SF			
Verbal comments made during discovery are not binding. Only the page 2015	plan(s) submitted will be reviewed for compliance with applicable			
and approval of this proposal and to conduct inspections related to	loyees to enter and remain on the property for the purpose of review this proposal.			
Signature:	<u>Date:</u>			
427	4/15/24			
Name (print):	Telephone #:			
JOSH GOBEL	360-226-1945			
Office use only				
Received by:	Date Received:			
Parcel #:				
Permit #:				
Zoning:				
Flood Zone: Yes No				
Zone Classification:				



PROJECT DESCRIPTION

Jesus Name Pentecostal Church is investigating the feasibility of a three-phase capital improvement project. The site located between Bishop Road and the interstate is gently sloping from Bishop Road towards I5. The two existing buildings on site will remain and continue to be utilized as part of the greater campus plan. The three phases include site work and the construction of a new approximately 24,000 sf building.

- Phase 1 (summer 2024)
 - o Paving of approximately 50,000 sf graveled parking are and associated improvements.
- Phase 2 (summer 2025)
 - o Construction of new driveways and 17,000 sf of site improvements
 - o Construction of new 6,000 sf gymnasium
 - o Construction of new 6,000 sf flex space.
- Phase 3 (tbd)
 - o Construction of 32,000 sf of site improvements
 - o Construction of new 12,000 sf sanctuary



GENERAL PROJECT INFORMATION

CONSTRUCTION OF AN APPROXIMATELY 24,000 SF A3 FACILTY TO INCLUDE NEW SANCTUARY, MEETING SPACE, AND LARGE GYMNASIUM FOR USE BY THE ONSITE SCHOOL. 12,000 SF GYM AND FLEX SPACE TO BE CONSTRUCTED IN PHASE 1 WITH THE 12,000 SF SANCTUARY TO BE CONSTRUCTED IN PHASE TWO.

EXISTING SITE AND SURROUNDING SITE INFORMATION:

- LOCATION: CHEHALIS IN LEWIS COUNTY
- TWO PLOTS OF TOTAL 3.95 (2.34+1.61) ACRES PARTITIONED BY PREVIOUS ROADWAY AND POSSIBLE UNDERGROUND POWERLINE
- SITE ALIGNED ABOUT 37° TOWARDS NORTHWEST FROM TRUE NORTH
- PROPERTY BOUNDARIES:
 - PLOT NORTH BISHOP ROAD (TWO WAY- ARTERIAL ROAD)
 - PLOT SOUTH INTERSTATE I-5
 - PLOT EAST DILLENBAUGH CREEK PLOT WEST - ADJACENT PROPERTY W/ WAREHOUSE BUILDING
- LOCATED IN URBAN GROWTH AREA ZONED FOR GENERAL COMMERCIAL SURROUNDED BY INDUSTRIAL ESTABLISHMENTS
- GENERAL LOCAL BUILDING HEIGHTS UP TO TWO STORIES
- PREDOMINANT BUILDING MATERIALS CORRUGATED METAL, LAP SIDING, ROOF SHINGLES, STUCCO AND CEMENT BOARD
- PREDOMINANT WIND DIRECTION FOR 6.2 MONTHS (OCT TO APR) FROM SOUTH @ 3.3-3.9MPH; FOR 5.8 MONTHS (APR-OCT) FROM WEST @ 4.0-4.7MPH)
- SITE HAS HYDRIC SOILS WITH LIQUEFACTION SUSCEPTIBILITY
- NOISE FROM HIGHWAY UP TO 70 TO 80 DB FROM 50' AWAY. SOUNDSCORE 69/100
- VIEWS TO MT. RAINIER, MT. ST. HELENS, MT. BAKER AND MT. ADAMS IN 80 MILE RADIUS

SITE INFORMATION:

PARCEL 1 PARCEL 2 ADDRESS: 1582 BISHOP RD, 1582 BISHOP RD, CHEHALIS, WA 98532 CHEHALIS, WA 98532 TAX PARCEL #: 017702001000 017702002000 CG - GENERAL COMMERCIAL ZONE PER CMC 17.63 ZONING:

CITY OF CHEHALIS JURISDICTION:

TOTAL SITE AREA: 2.340 ACRES (101,930 SF) 1.610 ACRES (70131SF)

BULK REGULATIONS PER TABLE 17.63.020 FOR C-G ZONE

MIN. LOT FRONTAGE: 50' MAX. LOT COVERAGE: 100% MAX. HEIGHT: 50' MINIMUM STREET SETBACK:10' MINIMUM ADJ. LOT SETBACK: 3'

USE CHART PER TABLE 17.78.020

A200 - ASSEMBLY OF LESS THAN 1,000 PERSONS AND A STAGE-PERMITTED USE PARKING REQUIRED = 1/4 OCCUPANTS

A310 - CHURCH FACILITY (MIXED USE) PERMITTED USE PARKING REQUIRED = AS REQUIRED FOR USE

A306 - CHURCH SEATING UP TO 299 PERSONS CONDITIONAL USE PARKING REQUIRED = 1/4 OCCUPANTS

PHASE 1: PAVE EXISTING PARKING LOT SURROUNDING CURRENT SANCTUARY

PHASE 2: CONSTRUCTION OF NEW GYM AND FOYER/FLEX SPACE REMAINING SITE IMPROVEMENTS

PHASE 3: CONSTRUCTION OF NEW SANCTUARY

PARKING COUNT

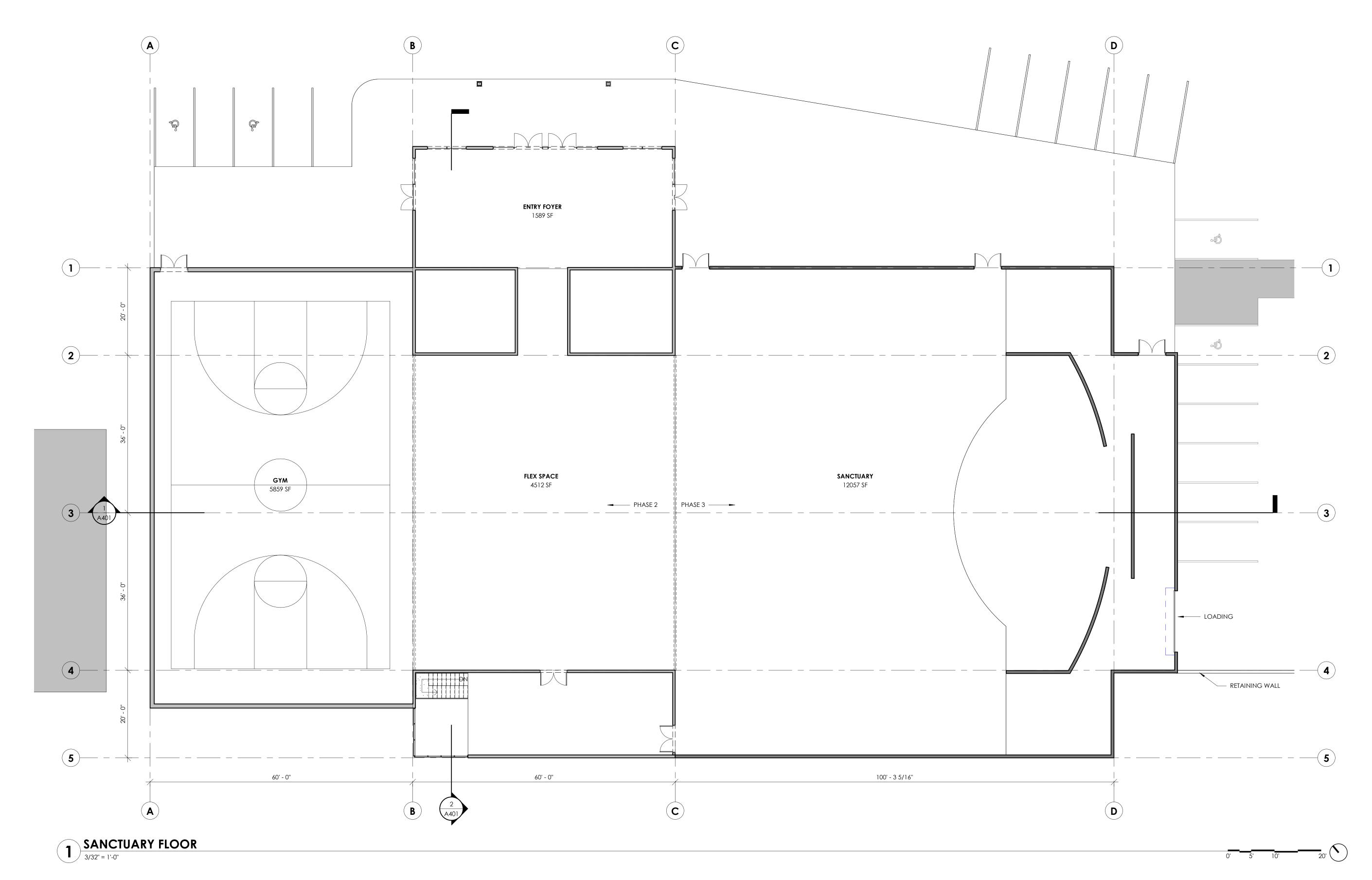
ADA STALL COMPACT STALL 23 STANDARD STALL 181 TOTAL STALLS 210

JESUS NAME PENTECOSTAL CHURCH

1582 BISHOP ROAD | CHEHALIS, WA

A101 SITE PLAN



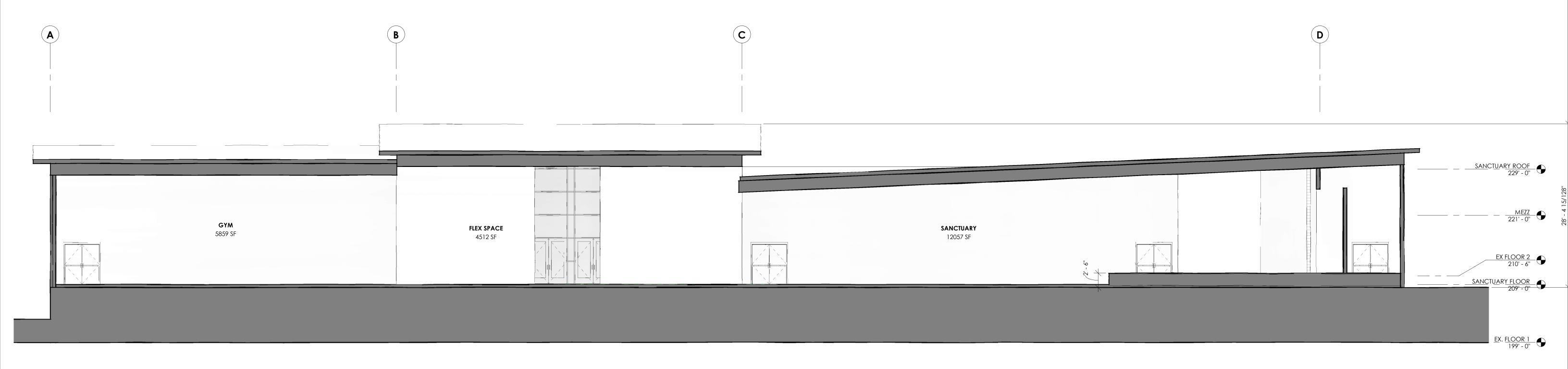


JESUS NAME PENTECOSTAL CHURCH

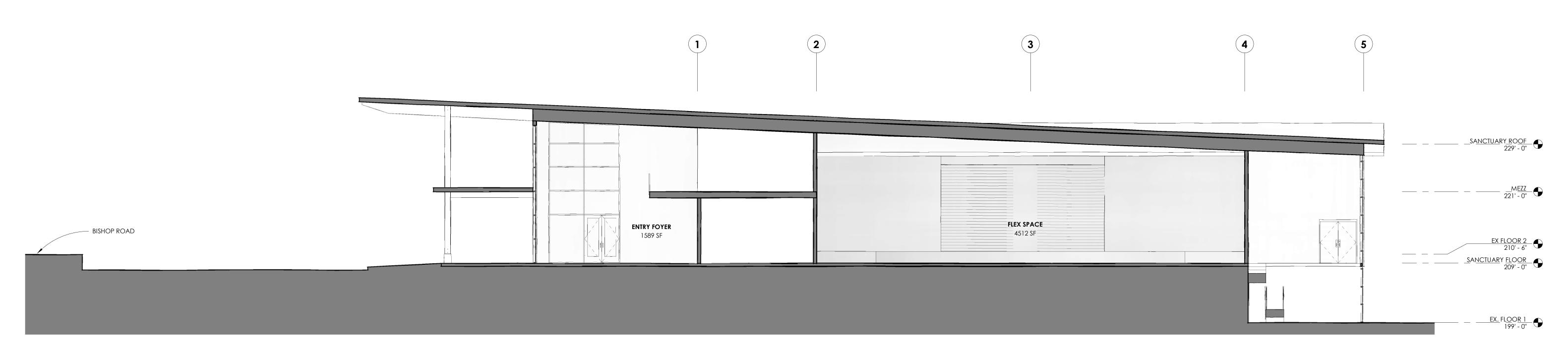
1582 BISHOP ROAD | CHEHALIS, WA

A201PLANS











JESUS NAME PENTECOSTAL CHURCH


1582 BISHOP ROAD | CHEHALIS, WA

CONCEPT DESIGN | APRIL 15, 2024

A401 SECTIONS



Emailed, 10 4/10/2024



Community Development Department

1321 S Market Blvd. Chehalis, WA 98532

(360) 345-2229 / Fax: (360) 345-1039

www.ci.chehalis.wa.us Vemail: comdev@ci.chehalis.wa.us


SPECIAL EVENT APPLICATION

submit at least 28 days in advance of proposed event

Will your event take place on City owned property?
No Yes if yes, insurance is required to be submitted along with the application.
*****Please note: Incomplete applications not accepted ******
INSURANCE — The City of Chehalis does not maintain insurance that will respond to claims against the applicant in connection with the permitted event by the applicant, its members, or those attending the event. Depending on the type of event you are planning, and the activity and risk level of your group, you may be required to obtain liability insurance in accordance with the City of Chehalis policy, name the City of Chehalis as an additional insured on the policy, and be responsible for providing proof of such insurance. If your event will take place on City of Chehalis property, you are required to provide proof of insurance. Insurance coverage shall be at a minimum of \$1,000,000 per occurrence and
\$2,000,000 general aggregate. Acceptable forms: <u>CG 20 26</u> or <u>CG 20 12.</u>
Please check the event type: Athletic Event Noise Permit Car Show Other Other
Name of Applicant/Organization: BHGRE Cheholis Location of event: 282 SW 13th St. Chohalis WA 98532
Person in Charge: LISSICA STUZA Address: SAME AS EVENT
Phone Number: Daytime: 345-1004 Work:Email: Jessicastura@nwhometeam
Additional Authorized Individuals: Math Bracky
Phone Number: Daytime: 345-1000 Work:Email: Matte nwhometeam com
Emergency Contact: 1851 (a - Poul of
Phone Number: Daytime: 870-0619 Work:Email: 1851Caenwhometeam.com
Type of Activity Planned (describe event): 5K Charity Pun Walk
Is this an event involving political or religious activity intended primarily for the communication or expression of ideas? (Please circle) YES (NO)

Will City of Ch	ehalis services be reques Street Closure Security Garbage Collection EMS			Sidewalk Closu Equipment Parking Restric Other_Nove	tions	·
Date(s) of Prop	posed Event: 5/19	12024				
Hours of Opera	ation: <u>110m - 3pr</u>	Λ				
Set-up Date/Ti	me: <u>5119 @10</u>	an				
Dismantling Da	te/Time: 5/19 @ :	3pm				
Number of Sta	ff/Volunteers: 10				i	
Estimated Num	nber of Participants: <u>5</u> [)-75				
LOCATION/STR SYIVELY	EET(S) INVOLVED (de	escribe area i	involved	in event, attacl		plan):
	erations - (Additional pdd) d? (Please circle) YES se circle) YES		icenses n	nay be required) - \	Vill there be:	
Animals? (Plea	se circle) YES (NO)	number	sr	oecies		
	ercial Vendors: (Please c required to have a curre		NO alis busine	ess license.		
Cooking/Food S	Service: (Please circle)	YES (NO)				
Fire/Fireworks/	Pyrotechnics: (Please cir	·cle) YES	10)			
Inflatables or A	musement Rides: (Please	e circle) YES	(NO)			
Mechanical Rid	es: (Please circle) YE 9	NO				
Portable Restro ADA requireme	•	es (10)	How ma	ny ? Some re	strooms must i	meet
Dumpsters: (Ple	ease circle) YES NO	How many and	where?_			
Signs: (Please ci	rcle) (YE) NO					
Stage: (Please o	circle) YES (NO)					

Other special considerations	<u> </u>	
List any special signs/barrica guarantee that the city will k		ested to be supplied by the City of Chehalis. There is no le.
ATT	ACH COPY OF SA	AFETY PLAN TO THIS APPLICATION*
*******	*****	***********
residents or businesses that	will likely be affe	orts, if any, have occurred, or you intend to make, to notify ected by your event. If permit is granted it will be the ose likely to be impacted. (i.e. street closures, no parking
ATTACH COPIES OF BE	ROCHURES, POST	TERS, FLYERS, OR MAILINGS ADVERTISING THIS EVENT
connection with the permitted the type of event you are plan liability insurance in accordance on the policy, and be responsi Chehalis property, you are req	event by the applaning, and the active with the City of Color providing parties to provide parties.	itain insurance that will respond to claims against the applicant in licant, its members, or those attending the event. Depending on ivity and risk level of your group, you may be required to obtain Chehalis policy, name the City of Chehalis as an additional insured proof of such insurance. If your event will take place on City of proof of insurance. Acceptable forms: CG 20 26 or CG 20 12. 100,000 per occurrence and \$2,000,000 general aggregate.
officers, officials, employees are injury or death of any person, of Applicant/Permittee/User, its ething done, permitted, or suffer	nd volunteers fron or for loss or dama employees, volunto ed by Applicant/Po	all defend, indemnify and hold harmless the City of Chehalis, its m and against any and all claims, suits, actions, or liabilities for age to property, which arises out of the acts or omissions of the eers, representatives or vendors, or from any activity, work or termittee/User, related to the permitted activity, except only such y the sole negligence of the City of Chehalis.
Signature of Applicant:) issioas	Shuga Date: 410/2024
Organization/Title: BHG	2ECheha	lis-Co
OFFICE USE ONLY:		
		Date approved/denied
DRC Reviewed: Parcel #:		Reason for denial
Permit #:	· · · · · · · · · · · · · · · · · · ·	

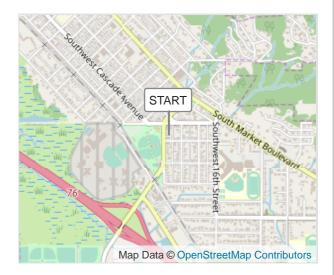


ROUTE INFORMATION



ROUTE LENGTH 3.122 miles

START **LAT:** 46.651196, **LNG:** -122.955058



NOTES

Unnamed Route



ROUTE DIRECTIONS

No	Miles	Turn	Directions
1	3.122		FINISH



Community Development Department

1321 S Market Blvd. Chehalis, WA 98532 (360) 345-2229 / Fax: (360) 345-1039

www.ci.chehalis.wa.us email: comdev@ci.chehalis.wa.us

SPECIAL EVENT APPLICATION

Will your ev	vent take place or	City owned prope	rty?		
□ No⊠ Y	es if yes, insurance	e is required to be sub	nitted <i>along wi</i>	th the application.	
		omplete applications r			
applicant in converse event. Dependently you may be returned the City of Chauch insurance proof of insurance	The City of Chehalis donnection with the perroding on the type of every equired to obtain liabilisehalis as an additional end of the content will tarance. Insurance coverneral aggregate. Additional aggregate.	oes not maintain insural mitted event by the app ent you are planning, ar ity insurance in accorda I insured on the policy, ke place on City of Chel	nce that will resplicant, its membered the activity and the with the City and be responsionalis property, you wimum of \$1,000	pond to claims against the ers, or those attending the old risk level of your group, y of Chehalis policy, name lible for providing proof of ou are required to provide 0,000 per occurrence and 6 20 12.	
	Noise Permit		Park Event	Ž.	
	Car Show		Parade		
	Car Silow	LI	Parade		
Name of Appli	Other			RCEMENT TORCH RUN	
Location of e Person in Char Phone Numbe Additional Aut	Other cant/Organization: <u>LE</u> vent: <u>SEE MAP</u> ge: <u>KUBEN RAMD</u> r: Daytime: <u>360)609</u> horized Individuals:	EWIS COUNTY L REZ Address: Work: MATT MCKNI	AW ENFOY _Email:		N. 11.
Location of e Person in Char Phone Numbe Additional Aut Phone Numbe	Othercant/Organization: <u>LE</u> vent: <u>SEE MAP</u> ge: <u>RUBEN RAMD</u> r: Daytime: <u>360)609</u> horized Individuals:	EWIS COUNTY L REZ Address: Work: Work: MATT MCKNI Work: 880-018	_AW ENFOR _Email:		4,45
Location of e Person in Char Phone Numbe Additional Aut Phone Numbe Emergency Co	Othercant/Organization: LE vent: SEE MP ge: KUBEN RAMD r: Daytime: 360)609 horized Individuals: r: Daytime: 345 423 ntact:	EWIS COUNTY L REZ Address: Work: MATT MCKN Work: 880-018	_AW ENFOR _Email: 5_Email: MMC	KNIGHTØCI, CHEHALIS, W	4,45
Location of e Person in Char Phone Numbe Additional Aut Phone Numbe Emergency Co	Othercant/Organization: LE vent: SEE MP ge: KUBEN RAMD r: Daytime: 360)609 horized Individuals: r: Daytime: 345 423 ntact:	EWIS COUNTY L REZ Address: Work: Work: MATT MCKNI Work: 880-018	_AW ENFOR _Email: 5_Email: MMC	KNIGHTØCI, CHEHALIS, W	4,45

Will City of Chehalis services be requested for: Street Closure PD WILL Do A3 ☐ Sidewalk Closure ☐ Security ☐ Equipment ☐ Garbage Collection ☐ Parking Restrictions ☐ EMS ☐ Other	-
Date(s) of Proposed Event: 5-31-24	
Hours of Operation:5-31-24	
Set-up Date/Time: 5-31-24 0900	
Dismantling Date/Time: 5-31-24 1500	
Number of Staff/Volunteers: 30	
Estimated Number of Participants: <u>75</u>	
LOCATION/STREET(S) INVOLVED (describe area involved in event, attach map/route うEE MAP	plan):
Special Considerations - (Additional permits and/or licenses may be required) - Will there be: Amplified sound? (Please circle) YES NO Alcohol? (Please circle) YES NO	
Animals? (Please circle) YES No number species	
Booths/Commercial Vendors: (Please circle) YES (ND) Each vendor is required to have a current City of Chehalis business license.	
Cooking/Food Service: (Please circle) YES NO	
Fire/Fireworks/Pyrotechnics: (Please circle) YES (NO)	
Inflatables or Amusement Rides: (Please circle) YES NO	
Mechanical Rides: (Please circle) YES (O)	
Portable Restrooms: (Please circle) YES NO How many ? Some restrooms must r ADA requirements.	neet
Dumpsters: (Please circle) YES NO How many and where?	
Signs: (Please circle) YES (NO	
Stage: (Please circle) YES NO	

Other s	pecial consi	derations: <u>N/A</u>	-				
	List any special signs/barricades/cones requested to be supplied by the City of Chehalis. There is no guarantee that the city will be able to provide.						
PD	WILL	PROVIDE					
		ATTACH CO	PY OF S	AFETY PLAN TO THIS A	PPLICATION*		
*****	*****	******	*****	*******	******		
resident respons	ts or busine	sses that will like	ly be aff	fected by your event. If	red, or you intend to make, to notify f permit is granted it will be the ed. (i.e. street closures, no parking		
					INGS ADVERTISING THIS EVENT		
connecti the type liability i on the p Chehalis	on with the of event you nsurance in a policy, and be property, yo	permitted event b u are planning, an accordance with th e responsible for p ou are required to	y the app d the act e City of providing provide	plicant, its members, or t tivity and risk level of yo Chehalis policy, name the proof of such insurance proof of insurance. Ac	chose attending the event. Depending or our group, you may be required to obtain e City of Chehalis as an additional insured. If your event will take place on City of ceptable forms: CG 20 26 or CG 20 12 and \$2,000,000 general aggregate.		
officers, injury or Applican thing do	officials, em death of an t/Permittee/ ne, permitte	ployees and volur y person, or for lo 'User, its employe d, or suffered by A	iteers from ss or dar es, volur oplicant/	om and against any and mage to property, which nteers, representatives o	nd hold harmless the City of Chehalis, its all claims, suits, actions, or liabilities for arises out of the acts or omissions of the r vendors, or from any activity, work or to the permitted activity, except only such the City of Chehalis.		
Signatu	re of Applic	ant: M: <u> </u>	-	49	Date: 1, 4-12-24		
Organiz	ation/Title:						
OFFICE U	SE ONLY:						
	THE PARTY OF THE P	Ву		Date approved/dei Reason for denial	nied		


Permit #: _

Additional Information:

Rolling slowdowns will occur and be monitored by uniformed officers and marked patrol vehicles.

Crossing streets will be blocked momentarily as needed by uniformed officers in marked patrol vehicles.

Arrangements for both have already been made and approved by the Lewis County Sheriff's Office, Chehalis Police Department, and Centralia Police Department.



Community Development Department

1321 S Market Blvd. Chehalis, WA 98532

(360) 345-2229 / Fax: (360) 345-1039

www.ci.chehalis.wa.us email: comdev@ci.chehalis.wa.us

SPECIAL EVENT APPLICATION

submit at least 28 days in advance of proposed event

Will	your	event	take	place	on City	y owned	property?

INSURANCE – The City of Cheha applicant in connection with the event. Depending on the type of you may be required to obtain the City of Chehalis as an addit such insurance. If your event we proof of insurance. Insurance \$2,000,000 general aggregate.	liability insurance in a cional insured on the cill take place on City of the	ccordance with policy, and be of Chehalis prop a minimum o	responsible for provide the City of Chernals (responsible for provide the provide the provide the responsible for providing the city of t	ding proof of
Please check the event type: Athletic Event Noise Permit		Stree	et Event Event	
Name of Applicant/Organization: Location of event: Bostfi Person in Charge: Mandy Phone Number: Daytime: Additional Authorized Individuals:	The Cumming ST. Thompson Address 428.9040 Work:	unity F		_
Phone Number: Daytime:		Ema	il:	=
Emergency Contact: Phone Number: Daytime:	Work:	Em	ail:	_
Type of Activity Planned (describe e				
this an event involving political pression of ideas? (Please circle) I participants pay a fee or make a	or religious activity	y intended p	rimarily for the c	ommunication

Will City of Chehalis services be requested for: Street Closure Security Garbage Collection Sidewalk Closure Equipment Equipment Parking Restrictions
□ FMS □ Other
Date(s) of Proposed Event: 5/7-10/31 - TUBdays + The 2nd Sat of the Hours of Operation: 10m-4pm
Set-up Date/Time: 8am
Dismantling Date/Time: 5011
Number of Staff/Volunteers:
Estimated Number of Participants: 300
LOCATION/STREET(S) INVOLVED (describe area involved in event, attach map/route plan): BOISHFUA ST.
Special Considerations - (Additional permits and/or licenses may be required) - Will there be:
Amplified sound? (Please circle) YES (NO)
Alcohol? (Please circle) (YES) NO
Animals? (Please circle) YES NO number species
Booths/Commercial Vendors: (Please circle) YES NO Each vendor is required to have a current City of Chehalis business license.
Cooking/Food Service: (Please circle) YES NO
Fire/Fireworks/Pyrotechnics: (Please circle) YES NO
Inflatables or Amusement Rides: (Please circle) YES NO
Mechanical Rides: (Please circle) YES NO
Portable Restrooms: (Please circle) YES NO How many?Some restrooms must meet
Dumpsters: (Please circle) YES NO How many and where?
Signs: (Please circle) (YES) NO
Stage: (Please circle) YES NO

List any special guarantee that	signs/barricades/cones requested to be supplied by the City of Chehalis. There is no the city will be able to provide.
Strut C	
	ATTACH COPY OF SAFETY PLAN TO THIS APPLICATION*
Public Relatio	DNS: Please state what efforts, if any, have occurred, or you intend to make, to notify
responsibility of e zones, noise, etc.)	event organizers to alert those likely to be impacted. (i.e. street closures, no parking
In Commu	inity is aware of the manut
INSURANCE – The Cit connection with the the type of event you liability insurance in a on the policy, and be Chehalis property, you Insurance coverage sha	ty of Chehalis does not maintain insurance that will respond to claims against the applicant in permitted event by the applicant, its members, or those attending the event. Depending on u are planning, and the activity and risk level of your group, you may be required to obtain accordance with the City of Chehalis policy, name the City of Chehalis as an additional insured responsible for providing proof of such insurance. If your event will take place on City of u are required to provide proof of insurance. Acceptable forms: CG 20 26 or CG 20 12. all be at a minimum of \$1,000,000 per occurrence and \$2,000,000 general aggregate.
injury or death of any p Applicant/Permittee/Use thing done, permitted, or injury or damage as shall Signature of Applicant:	olicant/Permittee/User shall defend, indemnify and hold harmless the City of Chehalis, its pyees and volunteers from and against any and all claims, suits, actions, or liabilities for person, or for loss or damage to property, which arises out of the acts or omissions of the er, its employees, volunteers, representatives or vendors, or from any activity, work or suffered by Applicant/Permittee/User, related to the permitted activity, except only such have been occasioned by the sole negligence of the City of Chehalis.
injury or death of any p Applicant/Permittee/Use thing done, permitted or	person, or for loss or damage to property, which arises out of the acts or omissions of the er, its employees, volunteers, representatives or vendors, or from any activity, work or suffered by Applicant/Permittee/User, related to the permitted activity, except only such have been occasioned by the sole negligence of the City of Chehalis.
injury or death of any p Applicant/Permittee/Use thing done, permitted, or injury or damage as shall Signature of Applicant: Organization/Title:	person, or for loss or damage to property, which arises out of the acts or omissions of the er, its employees, volunteers, representatives or vendors, or from any activity, work or suffered by Applicant/Permittee/User, related to the permitted activity, except only such have been occasioned by the sole negligence of the City of Chehalis. Date: 410144
injury or death of any p Applicant/Permittee/Use thing done, permitted, or injury or damage as shall Signature of Applicant:	person, or for loss or damage to property, which arises out of the acts or omissions of the er, its employees, volunteers, representatives or vendors, or from any activity, work or suffered by Applicant/Permittee/User, related to the permitted activity, except only such have been occasioned by the sole negligence of the City of Chehalis.

Market Tuisdays-dates

Manut Sat dates

	w
5/7	
6/4	
6/11	
6/18	
6125	
7/2	
3/9	
7/14	
7173	,

418 9113 8/10 9/14 10/12 7127

7130

8/4 8/13

8120

8127

913

9/10

9/17

9124

10/1

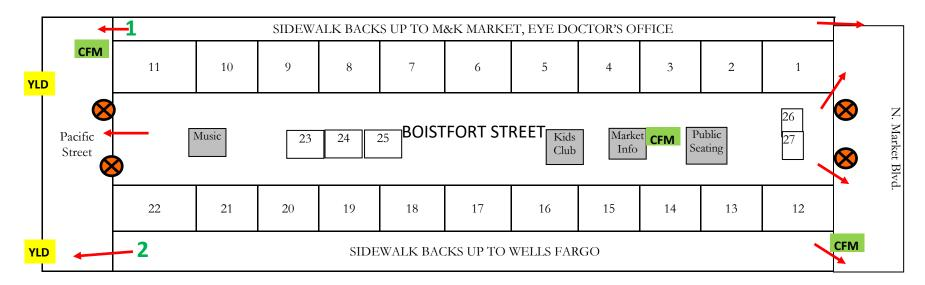
10/8

10/15

10122

10129

SITE MAP FOR 2020 CHEHALIS FARMERS MARKET



Pedestrian Ingress/Egress

Notes 1,2: vendors are required to leave sidewalks clear for non-customer pedestrians

Sidewalk widths: Curb to Wells Fargo: 118", Curb to MK Market: 115", sidewalk is wider between curb and Dr. Gallinger's office.

"Street Closed" barriers—note, these are spaced far enough that they do not impede pedestrian traffic. These are placed on Boistfort St., not on the main thoroughfares of Market and Pacific.

1

A-Frame signs—note: no CFM signage is placed in the thoroughfare streets

Crosswalk YIELD Signs, market in accordance with requests of Chehalis Police Department (per conversation w/chief—August 2017. These are placed in the crosswalks on the corners of Pacific & Boistfort

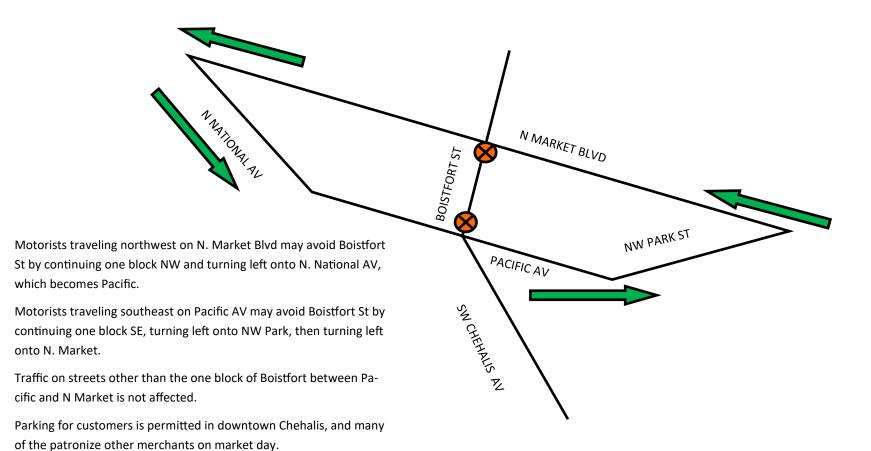
There are signs and banners attached to tents, but no independent banners are placed.

Should emergency vehicles need to enter the market, the market will move the cenor NW Market. Estimated emergency moving time, 5-7 minutes. Should an emergency cy occur within the market, moving will begin at the time a 911 call is placed. No other vehicles are parked on Boistfort St during market hours.

There are no rest rooms at the market. Vendors and customers have been instructed by the city to use the facilities adjacent to the parking lot at the NW end of N. Market

There are no "staging areas." Vendors unload their goods and equipment at their stalls, then move their vehicles. Boxes or crates that do not fit into the 10x10' tents are placed against the building wall behind them, with attention not to block the walkway.

PROPOSED DETOUR FOR VEHICLE TRAFFIC TO AVOID BOISTFORT STREET DURING CHEHALIS FARMERS MARKET—



Parking for vendors is restricted to areas non-adjacent to the down-town areas, including the lots at the NW end of N. Market. In 2017, the city asked our vendors to park in the dirt lot behind the Lewis County Historical Museum, a request with which we complied. Any complaints regarding vendor parking were dealt with at the time they were received.